



# WiRe Map Guidance

# Contents

What is WiRe?
To view the resources in specific local areas
To view the resources as a list that can be scrolled through
To move between map and table view
To make the map bigger – full screen
To exit full screen
To focus in on a specific area
To look through the Towns and Categories
To filter results
To view results
To focus in on resources
To view all the information about a resource
To check when the resource was last updated
To clear Town/Category selections
If you have any questions or comments

#### What is Well in Renfrewshire?

Well in Renfrewshire aims to increase the availability and knowledge of community-based and community-led wellbeing opportunities in Renfrewshire.

The Well in Renfrewshire (WiRe) map aims to make wellbeing opportunities in Renfrewshire easy to find.

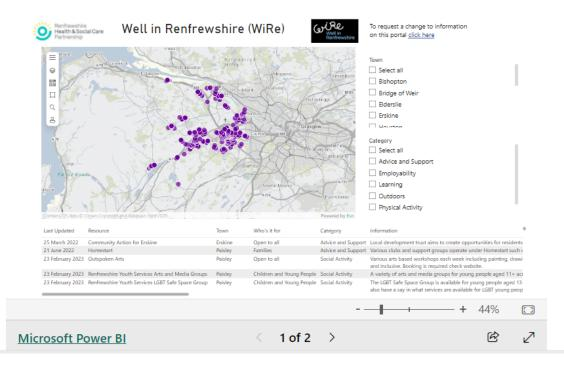
# To view the resources in specific local areas

#### **Community-Based Groups and Activities**

Well in Renfrewshire aims to increase the availability and knowledge of community-based and community-led wellbeing opportunities in Renfrewshire.

The WiRe map aims to make community resources in Renfrewshire easy to find. There are two ways to view the information:

- as a map with a text table below the map (page 1 of 2); or
- as a text only table (page 2 of 2)

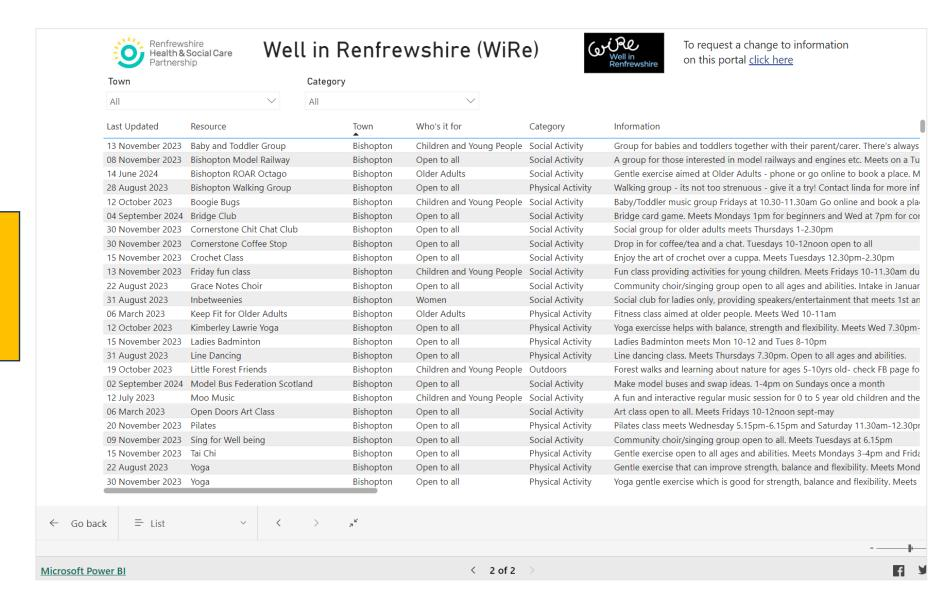


View as a map with a text table below the map.

## To view the resources as a list that can be scrolled through

View as a text only table.

Columns can be sorted by clicking the column title e.g. Town.



## To move between map and table view

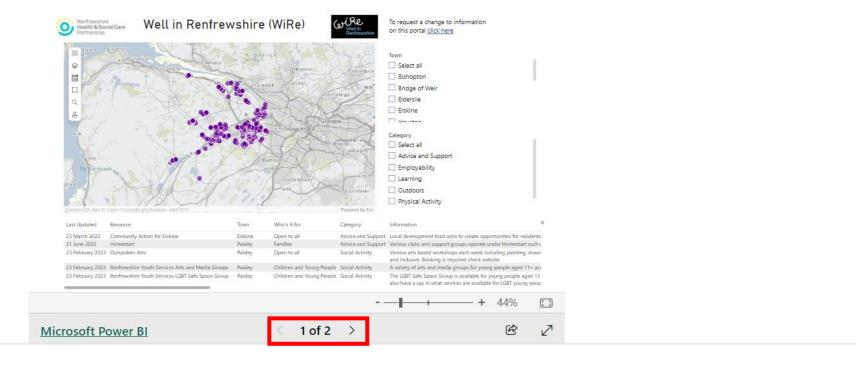
Click < or > at the bottom of the display to move between the map view (page 1) and the table view (page 2).

#### Community-Based Groups and Activities

Well in Renfrewshire aims to increase the availability and knowledge of community-based and community-led wellbeing opportunities in Renfrewshire.

The WiRe map aims to make community resources in Renfrewshire easy to find. There are two ways to view the information:

- as a map with a text table below the map (page 1 of 2); or
- as a text only table (page 2 of 2)



# To make the map bigger – full screen

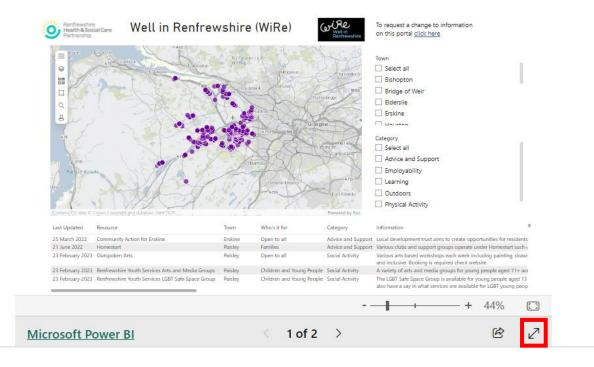
Click on the double headed arrow in the bottom right to open in full-screen.

#### Community-Based Groups and Activities

Well in Renfrewshire aims to increase the availability and knowledge of community-based and community-led wellbeing opportunities in Renfrewshire.

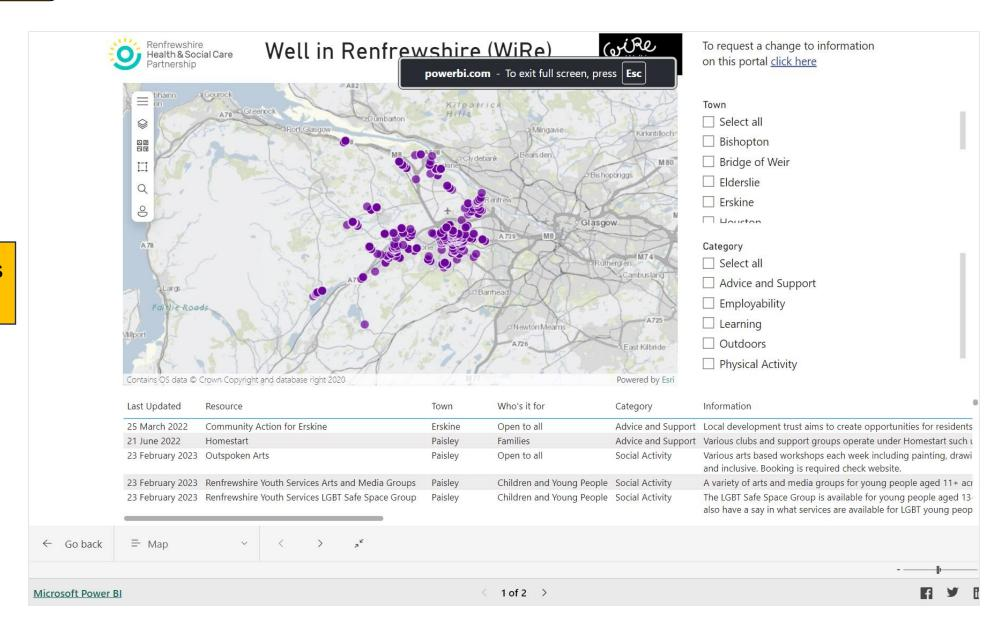
The WiRe map aims to make community resources in Renfrewshire easy to find. There are two ways to view the information:

- as a map with a text table below the map (page 1 of 2); or
- as a text only table (page 2 of 2)



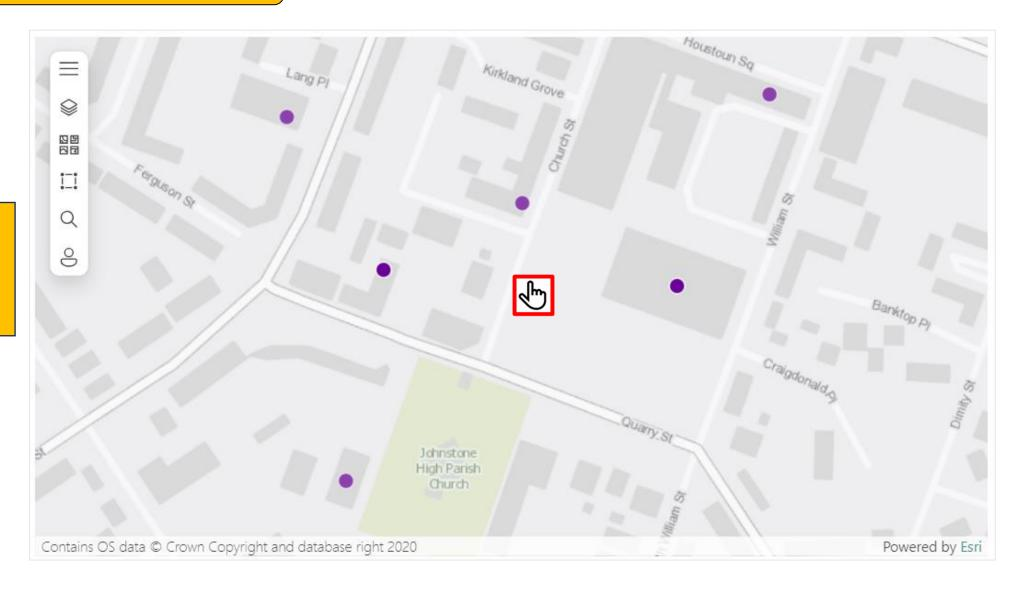
### To exit full screen

To exit full screen, press Esc on your keyboard.



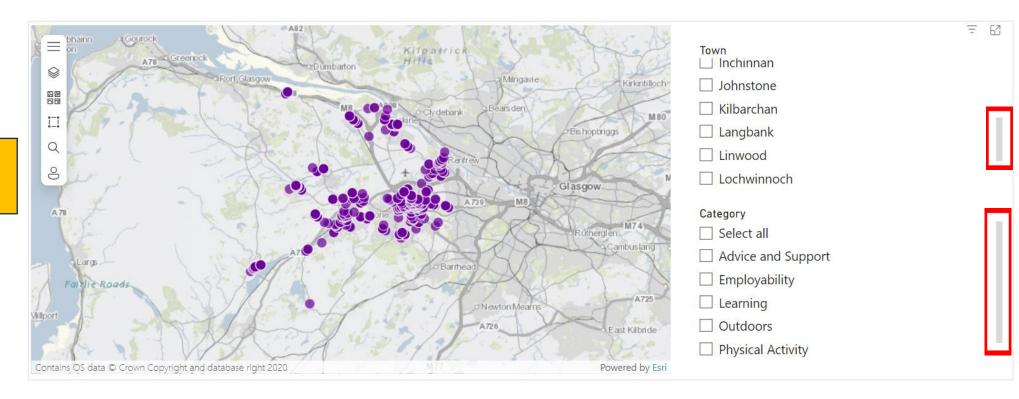
# To focus in on a specific area

Use your mouse wheel while the cursor is on the map to zoom in and out of the map.



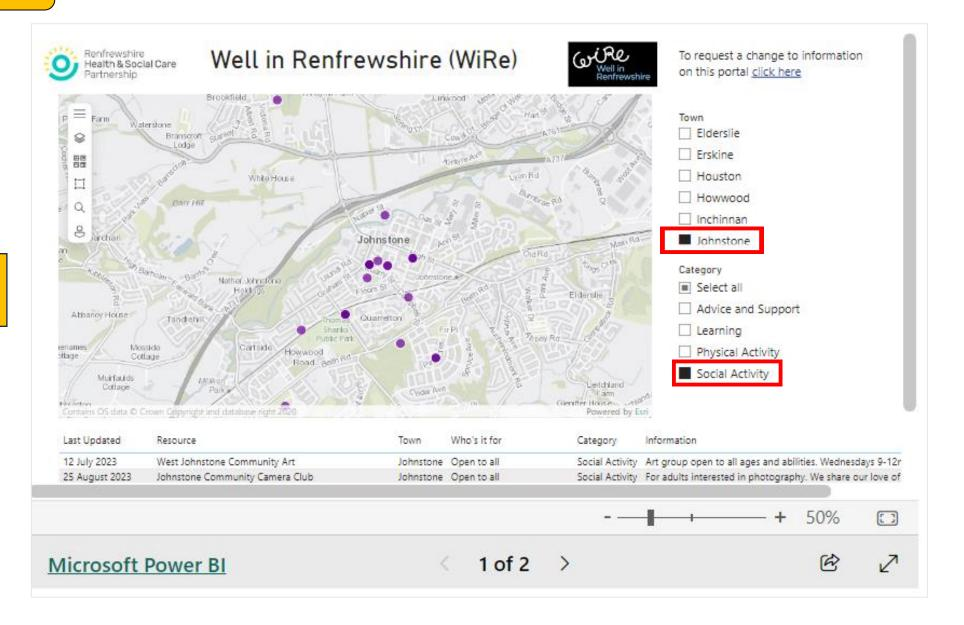
# To view the Town and Category filters

Use the sliders to view Towns and Categories.



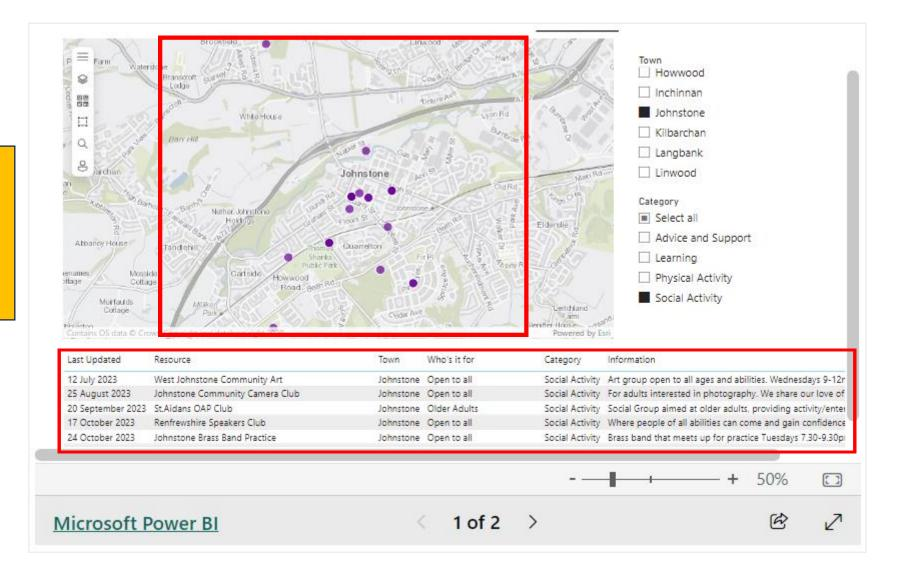
### To filter resources

Click on a box next to a Town and Category.



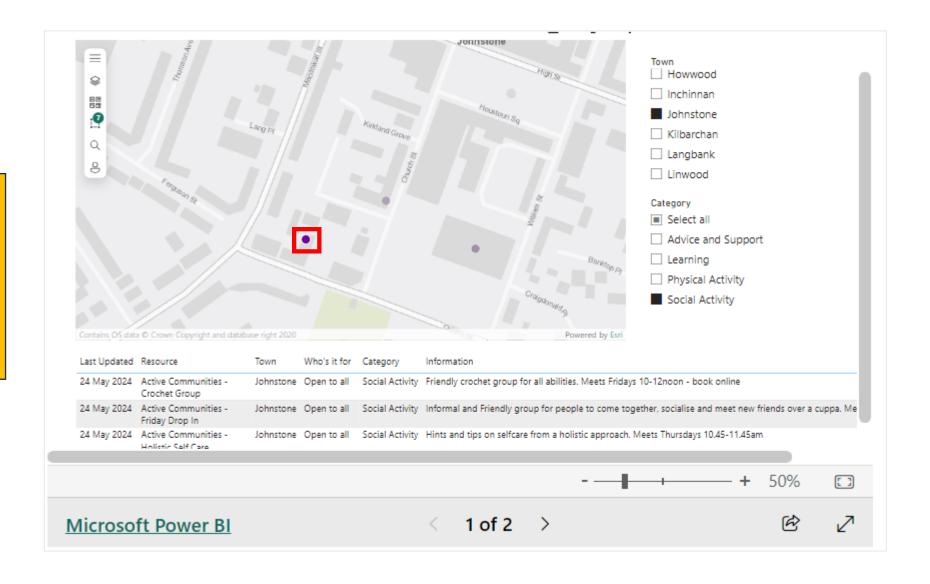
#### To view results

All resources in the selected town or category will be displayed as dots on the map and in the table below the map.



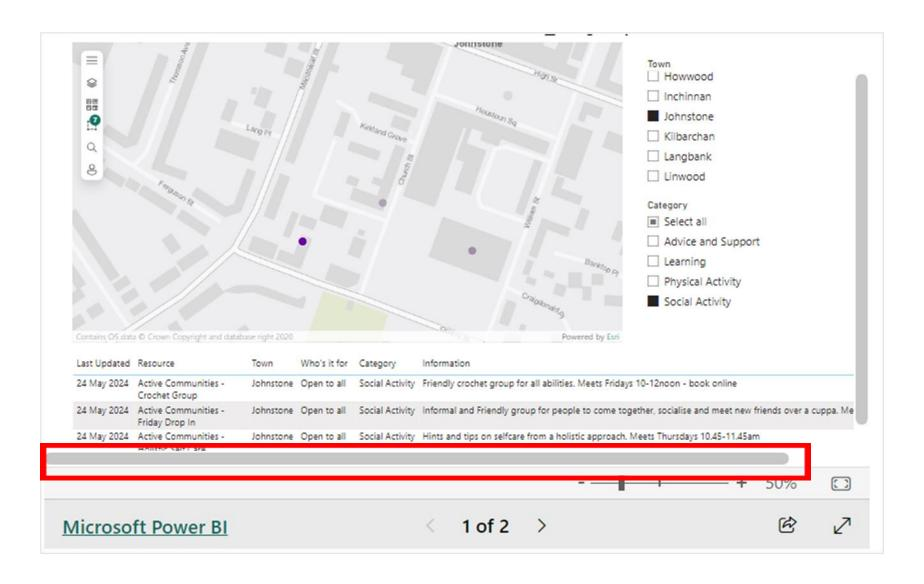
#### To focus in on resources

Click on a dot to get more information about resources in a building/location. The information will be displayed below the map.



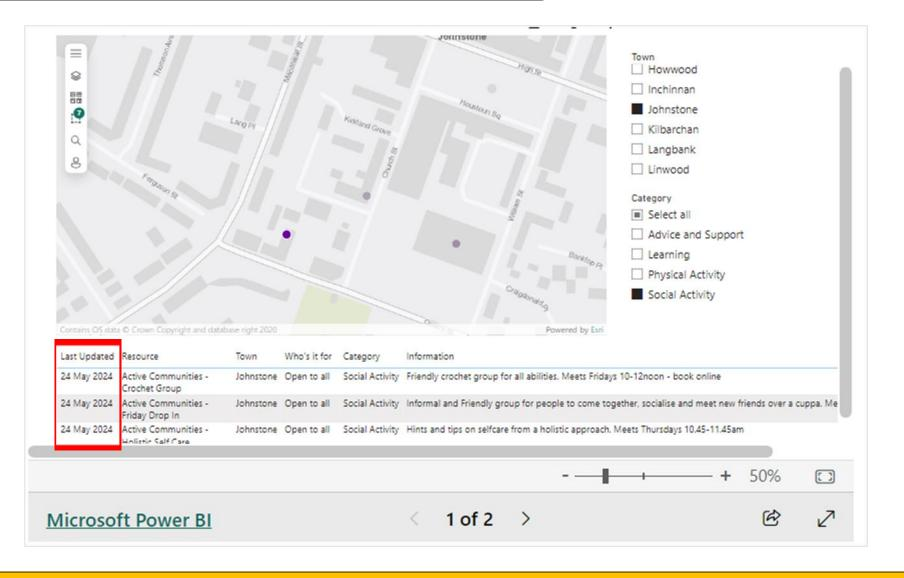
## To view all the information about a resource

Use the slider at the bottom to see more information about a resource.



# To check when the resource was last updated

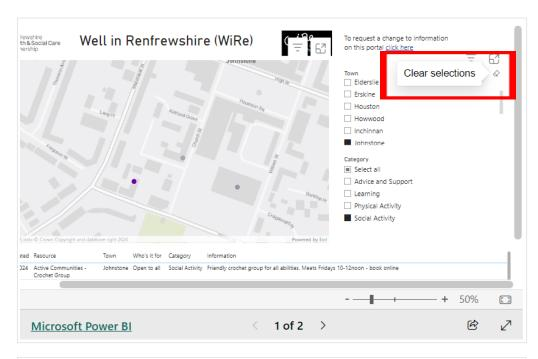
The Last Updated column tells you the last time someone confirmed that the resource existed\*.

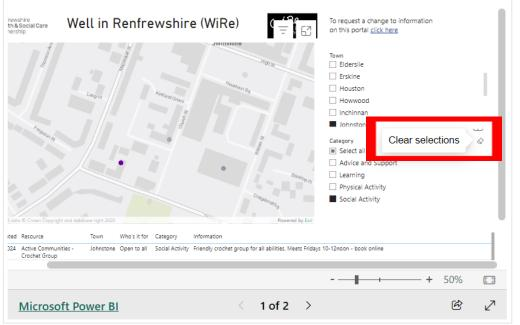


\*It's important that you contact the group before turning up in case the information has changed, and we just haven't been notified.

### To clear Town/Category selections

To clear your town and category selections, click Clear selections to the right of Town and Category.





# And finally.....

We aim to keep the information on the WiRe map up to date.

If you find something that is not as noted, or if you know of something that is not on the map, please let us know.

If you have any questions or comments about WiRe, please contact the HSCP's Community Partnerships Team

communitypartnershipsteam@renfrewshire.gov.uk.