

WiRe Map Guide



Contents

- 1. Introduction
- 2. Map View
- 3. Table View
- 4. View the map or table in full screen mode
- 5. Exit full screen mode
- 6. Zoom in on an area on the map
- 7. Map display
- 8. Website and Social Media links
- 9. Using the sliders to view all Towns, Categories
- 10. Viewing more information about a resource
- 11. Filter by Town, Category in map view
- 12. Clear Town, Category filters in map view
- 13. Filter by Town, Category in table view
- 14. Keyword Search
- 15. Check when a resource was last updated
- 16. Contact for more information

Introduction

 Well in Renfrewshire (WiRe) aims to increase the availability and knowledge of community-based and community-led wellbeing opportunities in Renfrewshire.

 The WiRe map aims to make wellbeing opportunities in Renfrewshire easy to find.

You may experience a bug in the programme resulting in the map changing shape. Please reload the web page if this happens.

Map view

Click < or > at the bottom of the display to move between the map view (page 1) and the table view (page 2).

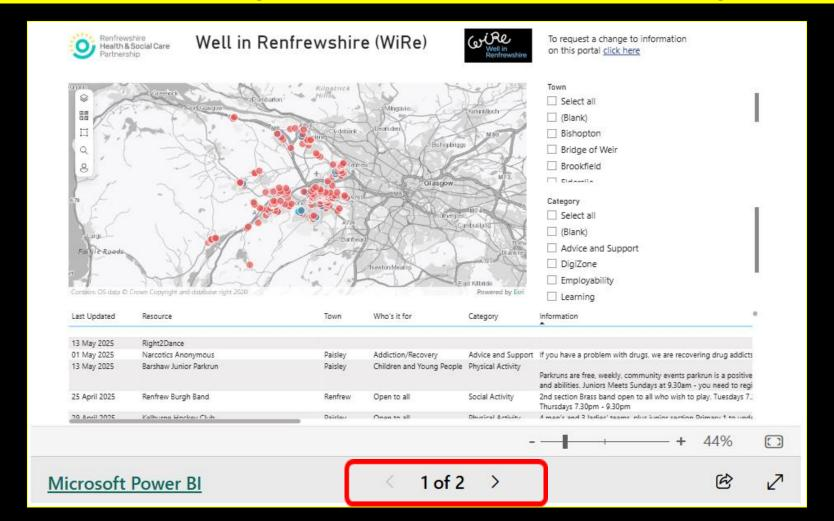
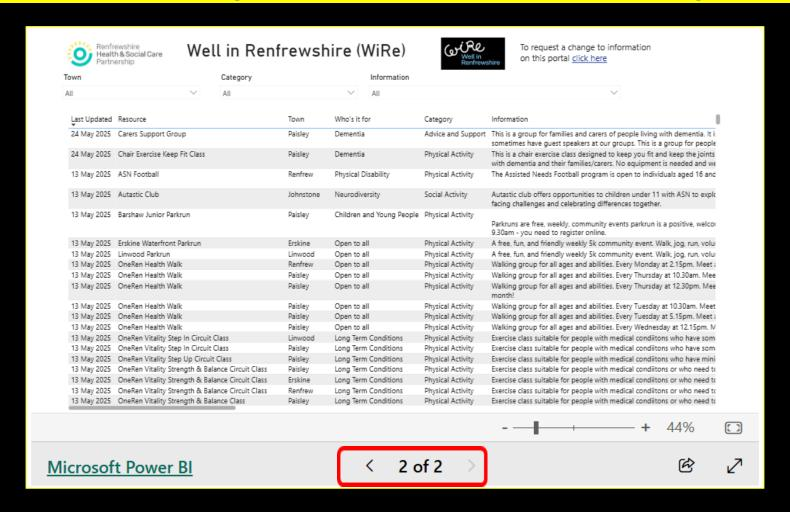
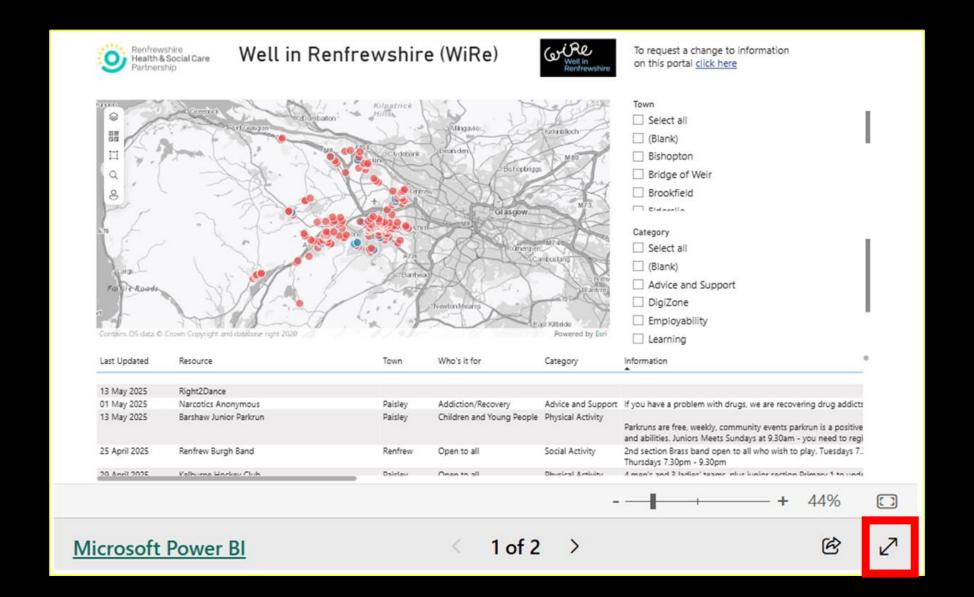


Table view

Click < or > at the bottom of the display to move between the map view (page 1) and the table view (page 2).



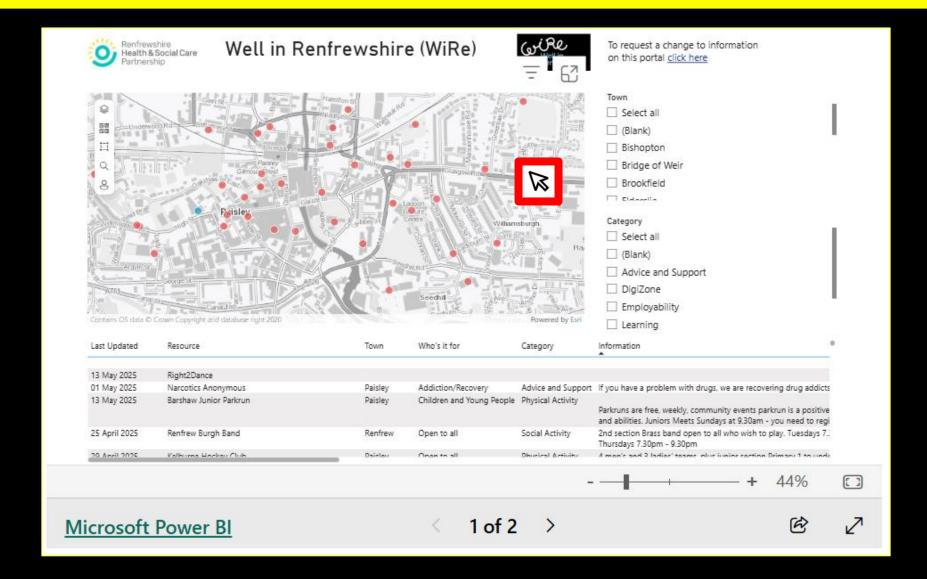
Click the double headed arrow to open in full-screen



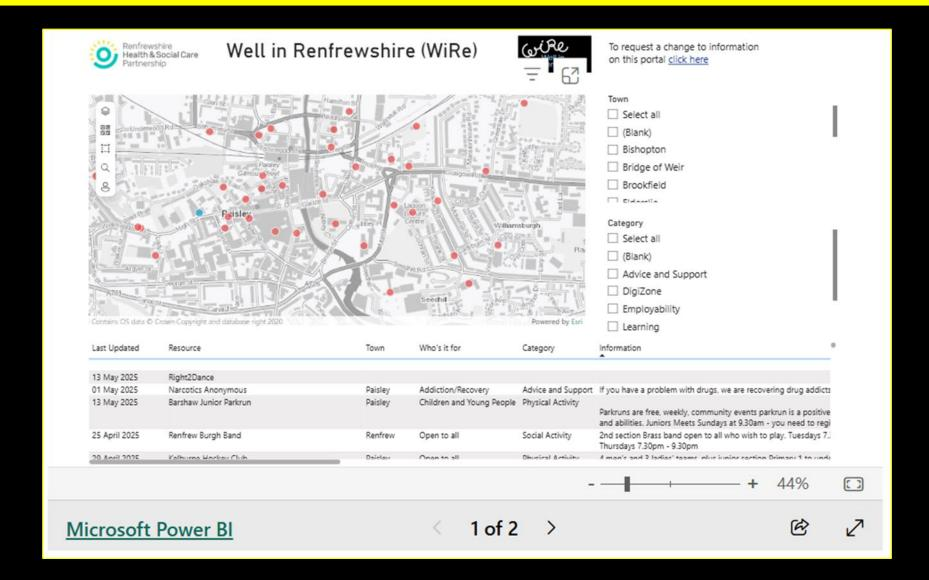
To exit full screen, press Esc on your keyboard



Use your mouse wheel while the cursor is on the map to zoom in and out



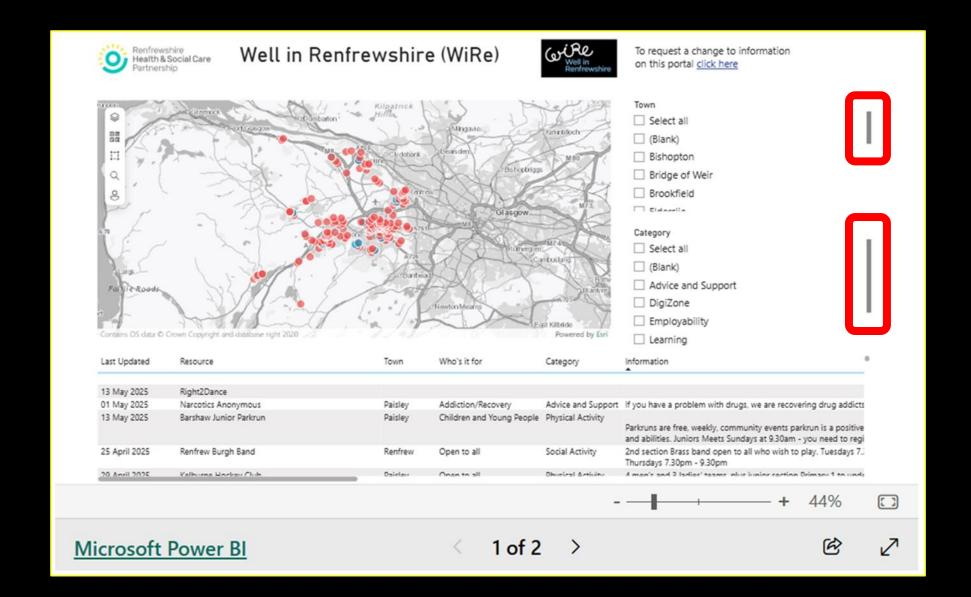
The dots represent buildings/locations with resources. The resources are listed in the table below the map.



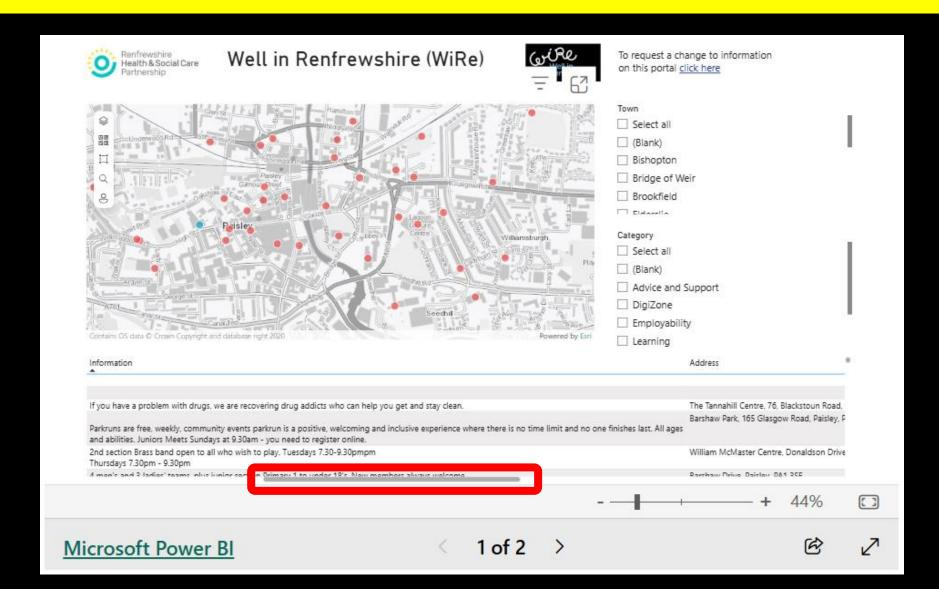
To get more information about a resource, visit their Website or Social Media page by clicking on a link



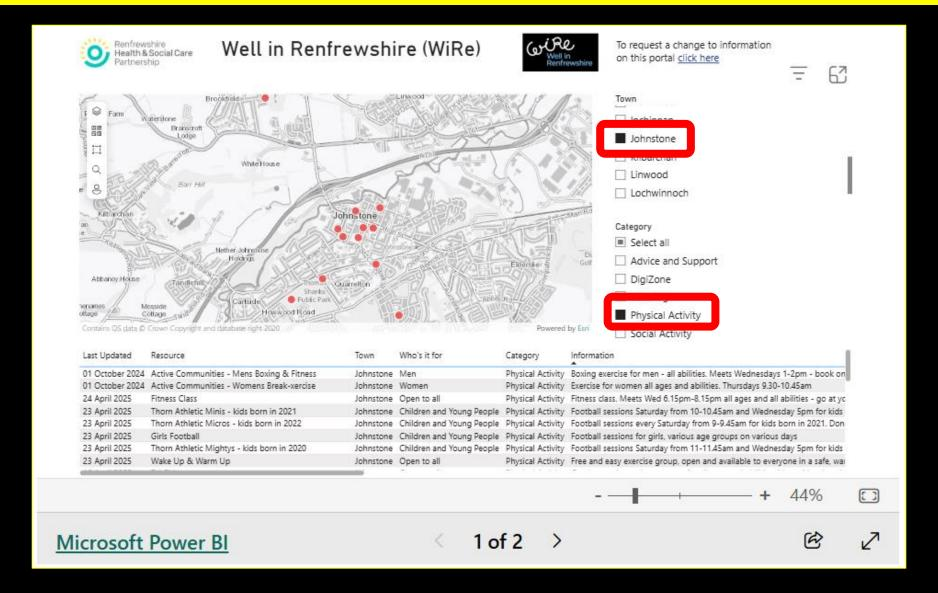
Use the sliders to view Towns and Categories



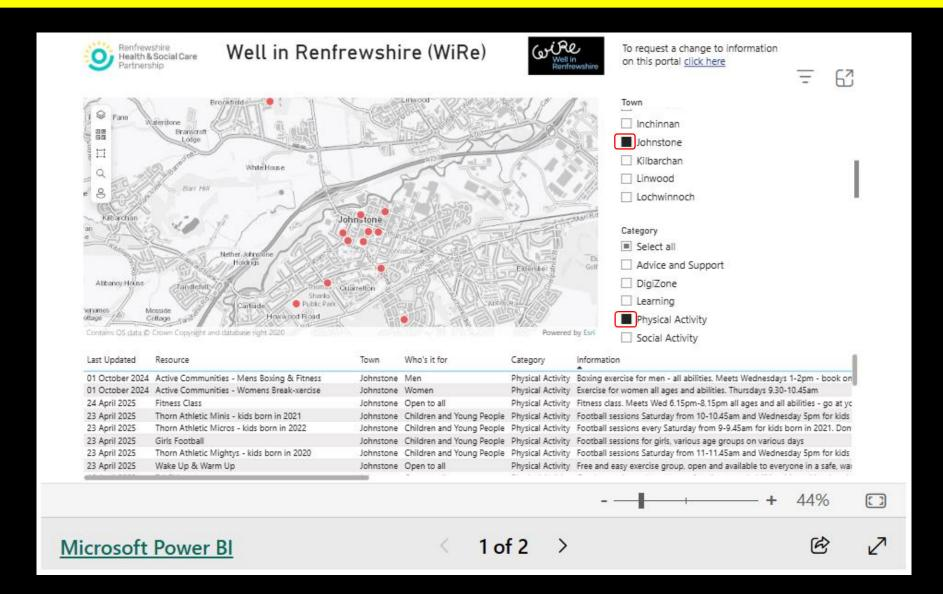
Use the slider at the bottom to view more information about a resource.



On map view, click on a box next to a Town and/or Category to filter resources.



To clear your town/category selections, click the black box next to your selection(s)



On table view, use the drop down to choose a Town and/or Category



Keyword Search

1. Click on the **Information** drop down to type your keyword, e.g. choir. This creates a list of all the information with 'choir' in it.

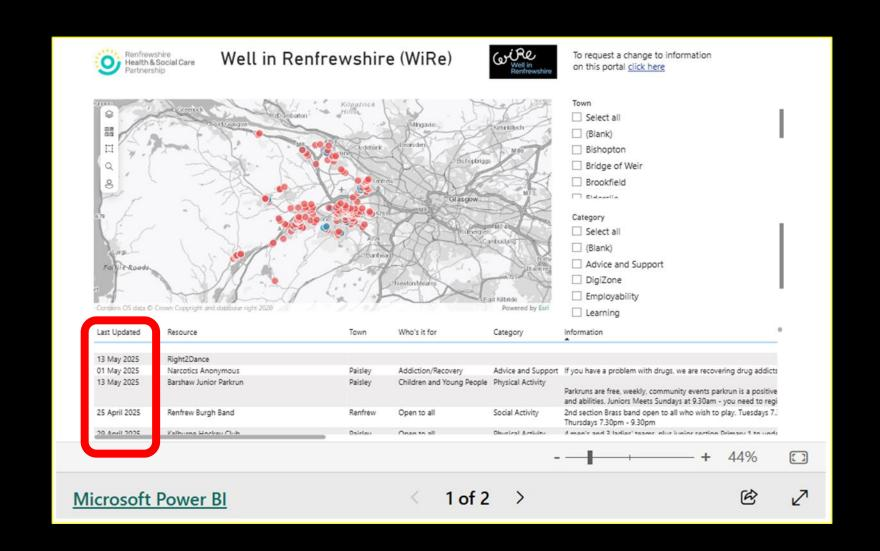
2. Click on a box to select a resource

3. To clear your selection, click the clear selections icon <a>◇





The Last Updated column tells you the last time someone confirmed the resource existed.



Contact

We aim to keep the information on the WiRe map up to date.

If you find something that is not as noted, or if you know of something that is not on the map, please let us know.

If you have any questions or comments about WiRe, please contact the HSCP's Community Partnerships Team.

communitypartnershipsteam@renfrewshire.gov.uk